

Parcel Map Review Committee Staff Report

Meeting Date: April 8, 2021 Agenda Item: 7A

TENTATIVE PARCEL MAP CASE NUMBER: WTPM21-0002 Boulder Creek

BRIEF SUMMARY OF REQUEST: A merger and subsequent re-division of three

existing parcels of land into four parcels of land

STAFF PLANNER: Planner's Name: Julee Olander

Phone Number: 775.328.3627

E-mail: jolander@washoecounty.us

CASE DESCRIPTION

For hearing, discussion and possible action to approve a tentative parcel map to allow the merger and subsequent re-division of three existing parcels of land into four parcels of land. The existing parcels are 2.48 acres, 5.29 acres and 3.58 acres in size, and the resulting parcels will be 2.69 acres, 3.54 acres and two parcels of 2.53 acres in size.

Applicant: Boulder Creek Enterprises

Property Owner: Burdick Excavating

Company & Boulder Creek Enterprises

Location: 632 Old US 395
APN: 046-032-02, 04 & 05
Parcel Sizes: 2.48, 5.29 & 3.58 acres
Master Plan: Rural Residential (RR)
Regulatory Zone: High Density Rural

(HDR)

Area Plan: South Valleys
Citizen Advisory Board: South Truckee

Meadows/Washoe

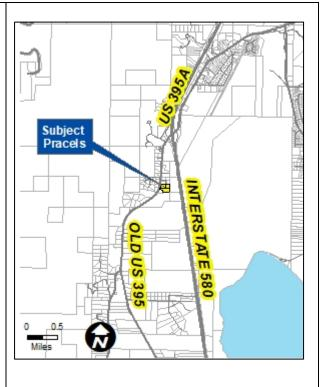
Valley

Development Code: Authorized in Article

606, Parcel Maps

Commission District: 2 – Commissioner

Lucey



STAFF RECOMMENDATION

APPROVE APPROVE WITH CONDITIONS

DENY

POSSIBLE MOTION

I move that, after giving reasoned consideration to the information contained within the staff report and the information received during the public meeting, that the Washoe County Parcel Map Review Committee approve Parcel Map Case Number WTPM21-0002 for Boulder Creek Enterprises, subject to the conditions of approval included as Exhibit A with the staff report, and make the determination that the following criteria is or will be adequately provided for pursuant to Washoe County Code, Section 110.606.30(i).

(Motion with Findings on Page 9)

1001 E. Ninth St., Reno, NV 89512-2845 **Telephone:** 775.328.6100 – Fax: 775.328.6133
www.washoecounty.us/csd/planning_and_development

Staff Report Contents

Parcel Map	3
Site Plan	
Tentative Parcel Map Evaluation	5
South Valleys Area Plan Modifiers	5
Background	5
Development Information	
Staff Comment on Required Findings	7
Recommendation	8
Motion	8
Appeal Process	9
Exhibits Contents	
Conditions of Approval	Exhibit A
Agency Review Comments	Exhibit B
Project Application	Exhibit C

Parcel Map

The purpose of a parcel map is to allow for the creation of subdivisions, merger and re-subdivision of existing lots, and common-interest communities consisting of four or fewer parcels pursuant to Washoe County Code Chapter 110, Article 606, *Parcel Maps*. A tentative parcel map must be submitted to the Planning and Building Division for the purpose of review prior to or concurrent with the final parcel map. Every tentative parcel map must be prepared by a professional land surveyor. The parcel map process exists to establish reasonable standards of design and procedures for subdividing in order to further the orderly layout and use of land and ensure proper legal descriptions and monumenting of subdivided land. Additionally, the process helps to safeguard the public health, safety and general welfare by establishing minimum standards of design and development for any land division platted in the unincorporated area of Washoe County. If the Washoe County Parcel Map Review Committee grants an approval of the tentative parcel map, that approval is subject to conditions of approval. Conditions of approval are requirements that may need to be completed during different stages of the proposed project. Those stages are typically:

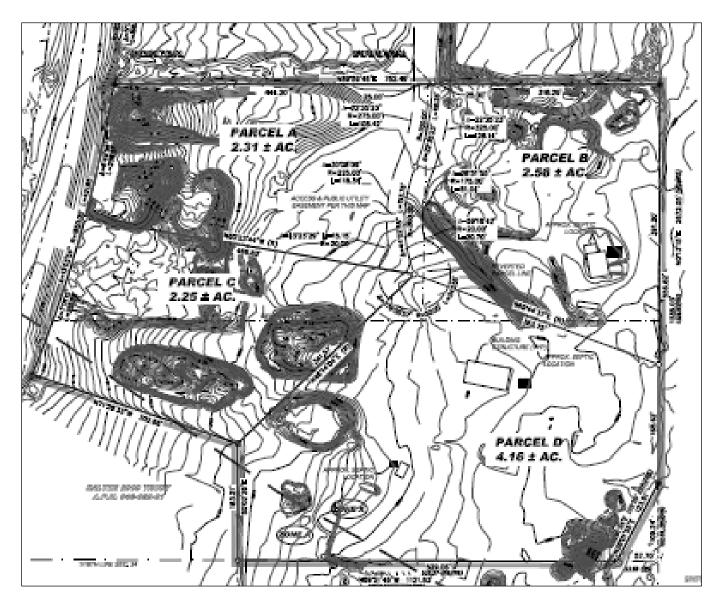
Staff Report Date: March 23, 2021

- Prior to recordation of a final map.
- Prior to obtaining a final inspection and/or a certificate of occupancy on a structure.
- Prior to the issuance of a business license or other permits/licenses.
- Some conditions of approval are referred to as "operational conditions." These conditions must be continually complied with for the life of the project.

Within 22 months from the date of approval of the tentative parcel map, the applicant must file a final parcel map along with any required supporting materials with the Planning and Building Division and the County Engineer showing that all conditions imposed by the Washoe County Parcel Map Review Committee have been met. Approval or conditional approval of a tentative parcel map imposes no obligation on the part of the Director of the Planning and Building Division or the Washoe County Board of County Commissioners to approve the final parcel map or to accept any public dedication shown on the tentative or final parcel map. Failure to submit a complete final parcel map and pay the required fees within the two year time period shall cease any further action on the map and shall render the tentative parcel map as expired.

The conditions of approval for Tentative Parcel Map Case Number WTPM21-0002 are attached to this staff report and will be included with the action order if approved by the Parcel Map Review Committee.

The subject property has a regulatory zone of High Density Rural (HDR). The proposed parcel map conforms to lot size and width requirements.



Site Plan

Tentative Parcel Map Evaluation

Regulatory Zone: High Density Rural (HDR)

Maximum Lot Potential: 4 lots

Number of Lots on Parcel Map: 4 lots

Minimum Lot Size Required: 2.0 acres

Minimum Lot Size on Parcel Map: 2.53 acres

Minimum Lot Width Required: 150 feet

Minimum Lot Width on Parcel Map: 163.21'

The tentative parcel map meets all minimum requirements for the High Density Rural (HDR) regulatory zone.

Development Suitability Constraints: The South Valleys Development Suitability Map, a part of the

South Valleys Area Plan, identifies the subject parcel as most suitable for development and very small portions with slopes

Staff Report Date: March 23, 2021

greater than 15%

Hydrographic Basin: The subject parcel is within the Washoe Valley Hydrographic

Basin.

The subject parcel is outside the Truckee Meadows Service Area (TMSA).

The proposed subdivision is not a second or subsequent division of a parcel map approved within the last five years.

South Valleys Area Plan Modifiers

The subject parcel is located within the South Valleys Area Plan. The following is the pertinent policy from the Area Plan Regulations:

Section 110.210.05 Water Rights Dedication Requirements.

(a) <u>Washoe Valley Hydrographic Basin.</u> Dedication of sufficient certificated water rights from the Washoe Valley Hydrographic Basin, or imported water rights from an adjoining hydrographic basin when a parcel is split by the Washoe Valley Hydrographic Basin, or "will serve" letters when served by a water purveyor, shall be provided for all development in the Washoe Valley Hydrographic Basin, including maps of division into large parcels, parcel maps, and subdivision maps, and new civic, commercial and industrial use types.

Background

A special use permit (WSUP16-001) for grading on the site was approved by the Board of Adjustment on February 2, 2017 to provide an overall code compliance plan to terminate operation of the existing unlawful commercial rock quarry. Although the approval was technically a special use permit for major grading, the real focus of the request was to establish a code compliance plan to phase out an existing illegal use on the property. There was an existing commercial rock quarry operating on the site along with a 2,000 square foot shop building and other ancillary uses such as a truck scale, a storage yard area, piles of rock, sheds, and gravel access roads. There is also a 768 square foot single family residence constructed in 1944 on the one parcel (APN: 046-032-04). The special use permit was conditioned to "remain in effect until March 1, 2021." The property owner was required to restore the site and cease all commercial operations.

Development Information

The applicant is requesting to create four parcels from the existing three parcels. The request is to merge and re-divide three parcels that are 2.48, 5.29, and 3.58 acres and create four parcels;

- 1. two parcels will be 2.53 acres;
- 2. one parcel will be 2.69 acres; and
- 3. one parcel will be 3.54 acres.

The applicant would like to create four parcels that could be developed for residential uses. The applicant indicates that access to all the parcels will be from an easement from Ophir Hill Road off Old US 395.



The parcels have a master plan designation of Rural Residential (RR) and the regulatory zone designation is High Density Rural (HDR). The minimum lot size requirement for HDR is 2 acres with a density requirement of 2.5 acres. The setback standards are 30 feet for the front yard, 30 feet for the rear yard, and 15 feet for the side yards. There is sufficient area on the parcels to meet these requirements and for the parcel with the residence to meet the requirements.

Washoe County will require a financial assurance acceptable to the Engineering department in an amount sufficient to re-grade the site to a condition suitable for residential development should the applicant fail to comply with the conditions of approval or let the parcel map expire.

Area Plan Evaluation

The subject parcel is located within the South Valleys Area Plan. The following is the pertinent policy from the Area Plan:

Relevant Area Plan Policies Reviewed

Policy	Brief Policy Description	Complies	Condition of Approval
SV.1.7	Regulatory Zones are permitted within the	Yes	No
	West Washoe Valley Rural Character		
	Management Area		

Reviewing Agencies

The following agencies/individuals received a copy of the project application for review and evaluation.

Washoe County Water Rights

Washoe County Engineering

WCHD - Environment Health

Washoe Storey Conservation

Washoe County Sherriff

Truckee Meadows Fire

Protection District

RTC Washoe

District

WCHD - Air Quality

Agency

jenglish@washoecounty.us

Dale Way / Brittany Lemon

dway@tmfpd.us / blemon@tmfpd.us

Staff Report Date: March 23, 2021

All conditions required by	y the contacted agencies can be found in Exhibit A, Conditions o	f Approval.

X

 \boxtimes

Staff Comment on Required Findings

WCC Section 110.606.30(i) requires that all of the following findings be made to the satisfaction of the Washoe County Parcel Map Review Committee before granting approval of the request. Staff has completed an analysis of the application and has determined that the proposal is in compliance with the required findings as follows.

1) General improvement considerations for all parcel maps including, but not limited to:

Sent to

Review

 \boxtimes

 \boxtimes

 \boxtimes

 \boxtimes

 \boxtimes

 \boxtimes

 \boxtimes

 \boxtimes

- a) Environmental and health laws and regulations concerning water and air pollution, the disposal of solid waste, facilities to supply water, community or public sewage disposal and, where applicable, individual systems for sewage disposal.
 - <u>Staff Comment</u>: Compliance with all applicable environmental and health laws and regulations concerning water and air pollution, the disposal of solid waste, facilities to supply water, and sewage disposal will be ensured prior to recordation of the final map or prior to approval of a development permit on the subject site. The application was reviewed by the appropriate agencies and no recommendation for denial was received.
- b) The availability of water which meets applicable health standards and is sufficient for the reasonably foreseeable needs of the subdivision.
 - <u>Staff Comment</u>: Each lot will be provide water by individual wells. The Nevada State Engineer's office will be contacted as conditioned to obtain the necessary dedicated water rights.
- c) The availability and accessibility of utilities.
 - <u>Staff Comment</u>. The lots will connect with NV Energy for power, individual septic systems on each lot will be install for sewer service and individual wells on each lot will be install for water service.
- d) The availability and accessibility of public services such as schools, police and fire protection, transportation, recreation and parks.
 - <u>Staff Comment:</u> The application was reviewed by the appropriate agencies and no recommendation for denial was received.

- e) Conformity with the zoning ordinances and master plan.
 - <u>Staff Comment</u>: The proposed division of land is in conformity with the existing High Density Rural (HDR) regulatory zone and the applicable provisions of the Washoe County Development Code and Master Plan. The proposal also meets the South Valleys Area Plan modifier requirements.
- f) General conformity with the governing body's master plan of streets and highways.
 - <u>Staff Comment</u>: The application was reviewed by the appropriate agencies and no recommendation for denial was received, the proposal is in conformance with the area plan and master plans for streets and highways.
- g) The effect of the proposed subdivision on existing public streets and the need for new streets or highways to serve the subdivision.
 - <u>Staff Comment</u>: The applicant indicates that access to all the parcels will be from an easement from Ophir Hill Road off Old US 395.
- h) Physical characteristics of the land such as floodplain, slope and soil.
 - <u>Staff Comment</u>. The applicant states that there are no wetlands, slopes of hillsides in the access of 15%, geologic hazards and only a small are in one parcel (APN: 046-032-05) shows within the FEMA floodplain. The majority of the site show in an area of minimal flood hazard. The application was reviewed by the appropriate agencies, including Washoe County Engineering and Capital Projects Division, and no recommendation for denial was received.
- i) The recommendations and comments of those entities reviewing the tentative parcel map pursuant to NRS 278.330 and 278.348, inclusive.
 - <u>Staff Comment</u>: All recommended conditions of approval have been included with the staff report. These sections of Nevada Revised Statutes deal with technical review of the map and were reviewed by appropriate agencies for health and utility considerations.
- j) The availability and accessibility of fire protection including, but not limited to, the availability and accessibility of water and services for the prevention and containment of fires including fires in wild lands.
 - <u>Staff Comment</u>: The application was reviewed by the appropriate agencies and no recommendation for denial was received.
- k) Community antenna television (CATV) conduit and pull wire.
 - <u>Staff Comment</u>: The application was reviewed by the appropriate agencies and no recommendation for denial was received. All appropriate easements shall be provided prior to approval of the final map.
- I) Recreation and trail easements.
 - <u>Staff Comment</u>: The application was reviewed by the appropriate agencies and no recommendation for denial was received.

Recommendation

After thorough analysis and review, Parcel Map Case Number WTPM21-0002 is being recommended for approval with conditions. Staff offers the following motion for the Parcel Map Review Committee's consideration.

Motion

I move that, after giving reasoned consideration to the information contained within the staff report and the information received during the public meeting, that the Washoe County Parcel Map Review Committee approve Parcel Map Case Number WTPM21-0002

Staff Report Date: March 23, 2021

for Boulder Creek Enterprises, subject to the conditions of approval included as Exhibit A with the staff report, and make the determination that the following criteria is or will be adequately provided for pursuant to Washoe County Code, Section 110.606.30(i):

- 1) General improvement considerations for all parcel maps including, but not limited to:
 - a) Environmental and health laws and regulations concerning water and air pollution, the disposal of solid waste, facilities to supply water, community or public sewage disposal and, where applicable, individual systems for sewage disposal;
 - b) The availability of water which meets applicable health standards and is sufficient for the reasonably foreseeable needs of the subdivision;
 - c) The availability and accessibility of utilities;
 - d) The availability and accessibility of public services such as schools, police and fire protection, transportation, recreation and parks;
 - e) Conformity with the zoning ordinances and master plan;
 - f) General conformity with the governing body's master plan of streets and highways;
 - g) The effect of the proposed subdivision on existing public streets and the need for new streets or highways to serve the subdivision;
 - h) Physical characteristics of the land such as floodplain, slope and soil;
 - i) The recommendations and comments of those entities reviewing the tentative parcel map pursuant to NRS 278.330 and 278.348, inclusive;
 - j) The availability and accessibility of fire protection including, but not limited to, the availability and accessibility of water and services for the prevention and containment of fires including fires in wild lands:
 - k) Community antenna television (CATV) conduit and pull wire; and
 - I) Recreation and trail easements.

Appeal Process

Parcel Map Review Committee action will be effective 10 calendar days after the written decision is filed with the Secretary to the Parcel Map Review Committee, unless the action is appealed to the Washoe County Board of County Commissioners, in which case the outcome of the appeal shall be determined by the Board of County Commissioners. Any appeal must be filed in writing within 10 calendar days from the date the written decision is filed with and signed by the Secretary of the Parcel Map Review Committee and mailed to the applicant.

Applicant/ Owner: Boulder Creek Enterprises

P.O. Box 22330

Carson City, NV 89721

Representative: Lumos & Associates

9222 Protype Drive Reno, NV 89521

Email: jgomex@Lumosinc.com



Conditions of Approval

Tentative Parcel Map Case Number WTPM21-0002

The tentative parcel map approved under Parcel Map Case Number WTPM21-0002 shall be carried out in accordance with the conditions of approval granted by the Washoe County Parcel Map Review Committee on April 8, 2021. Conditions of approval are requirements placed on a permit or development by each reviewing agency. These conditions of approval may require submittal of documents, applications, fees, inspections, amendments to plans, and more. These conditions do not relieve the applicant of the obligation to obtain any other approvals and licenses from relevant authorities required under any other act or to abide by all other generally applicable codes, and neither these conditions nor the approval by the County of this project/use override or negate any other applicable restrictions on uses or development on the property.

<u>Unless otherwise specified</u>, all conditions related to the approval of this tentative parcel map shall be met or financial assurance must be provided to satisfy the conditions of approval prior to the recordation of a final parcel map. The agency responsible for determining compliance with a specific condition shall determine whether the condition must be fully completed or whether the applicant shall be offered the option of providing financial assurance. All agreements, easements, or other documentation required by these conditions shall have a copy filed with the County Engineer and the Planning and Building Division.

Compliance with the conditions of approval related to this tentative parcel map is the responsibility of the applicant, his/her successor in interest, and all owners, assignees, and occupants of the property and their successors in interest. Failure to comply with any of the conditions imposed in the approval of the tentative parcel map may result in the institution of revocation procedures.

Washoe County reserves the right to review and revise the conditions of approval related to this tentative parcel map should it be determined that a subsequent license or permit issued by Washoe County violates the intent of this approval.

For the purpose of conditions imposed by Washoe County, "may" is permissive and "shall" or "must" is mandatory.

Conditions of approval are usually complied with at different stages of the proposed project. Those stages are typically:

- Prior to recordation of a final map.
- Prior to obtaining a final inspection and/or a certificate of occupancy.
- Prior to the issuance of a business license or other permits/licenses.
- Some "conditions of approval" are referred to as "operational conditions." These conditions must be continually complied with for the life of the project.

The Washoe County Commission oversees many of the reviewing agencies/departments with the exception of the following agencies.

 The DISTRICT BOARD OF HEALTH, through the Washoe County Health District, has jurisdiction over all public health matters in the Health District. Any conditions set by the Health District must be appealed to the District Board of Health. FOLLOWING ARE CONDITIONS OF APPROVAL REQUIRED BY THE REVIEWING AGENCIES. EACH CONDITION MUST BE MET TO THE SATISFACTION OF THE ISSUING AGENCY.

Washoe County Planning and Building Division

1. The following conditions are requirements of the Planning and Building Division, which shall be responsible for determining compliance with these conditions.

Contact: Julee Olander, 775.328.3627, jolander@washoecounty.us

- a. The applicant shall attach a copy of the action order approving this project to all permits and applications (including building permits) applied for as part of this tentative parcel map.
- b. The final map shall be in substantial compliance with all plans and documents submitted as part of this tentative parcel map application, and with any amendments imposed by the Parcel Map Review Committee. All documentation necessary to satisfy the conditions noted below shall accompany the final map when submitted to the County Engineer and the Planning and Building Division.
- c. The applicant shall comply with all the conditions of approval and shall submit a final map for signature by the Director of the Planning and Building Division within 22 months from the date of approval by the Parcel Map Review Committee. Each agency responsible for imposing conditions may determine whether its conditions must be fully completed or whether the applicant shall be offered the option of providing financial assurances as a means of assuring compliance.
- d. The final map shall contain the following jurat:

DIRECTOR OF PLANNING AND BUILDING CERTIFICATE

THE FINAL PARCEL MAP CASE NO. WTPM21-0002 MEETS ALL APPLICABLE STATUTES, ORDINANCES AND CODE PROVISIONS; IS IN SUBSTANTIAL CONFORMANCE WITH THE TENTATIVE MAP AND ITS CONDITIONS, WHICH ARE INCORPORATED HEREIN BY THIS REFERENCE, AND THOSE CONDITIONS HAVE BEEN SATISFIED FOR RECORDATION OF THIS MAP. THE OFFER(S) OF DEDICATION IS (ARE) REJECTED AT THIS TIME BUT WILL REMAIN OPEN IN ACCORDANCE WITH NEVADA REVISED STATUTES CHAPTER 278.

THIS FINAL	_ MA	P IS APPE	ROVED AN	D ACCEPT	ED THI	S	DAY	OF
		, 20	, BY T	HE DIREC	TOR O	F PLANN	ING A	AND
BUILDINIG	OF	WASHOE	COUNTY,	NEVADA,	IN AC	CORDAN	CE W	/ITH
NEVADA RI	EVISI	ED STATU	ΓES 278.47	1 THROUG	H 278.4	725.		

MOJRA HAUENSTEIN, DIRECTOR, PLANNING AND BUILDING DIVISION

e. The applicant has indicated that the proposed improvements will not exceed the major grading thresholds that require a special use permit. If the final construction drawings for the map include grading that exceeds the *Major Grading Permit Thresholds* listed in Article 438 Grading Standards, the applicant shall apply for a special use permit for grading; this approval may take up to three months to process. In addition, all related standards within the Washoe County Development Code shall be met on the construction drawings.

- f. The approval for this tentative parcel map does not include improvements for driveways to building pads. Grading for access to building pads, if they exceed the criteria stated in the previous condition, shall require a special use permit.
- g. The previously approved grading plans and grading permit (WBLD16-100255) shall be completed, or if expired shall be resubmitted, and then completed prior to final map recordation.
- h. As an alternative to conditioning above, the property owner may submit new grading plans showing how the property will be regraded to adequately accommodate future residential use. The use and construction of rockery walls, retaining walls, or other similar design techniques may be utilized. All restorative grading shall be completed prior to final map recordation.
- i. The subject property shall be restored to a natural state (per approved grading plans, and to the extent possible) and all commercial aggregate operations shall cease (to include the removal of equipment used for commercial purposes). Any remaining large boulders will be strategically placed within the parcels to achieve a natural appearance. The finished grade of all parcels shall be designed to adequately accommodate future residential use.
- j. The applicant shall submit a plan for the control of noxious weeds as part of the grading permit approval. All revegetation of disturbed areas must be accomplished utilizing native shrubs, grasses, and forbs.
- k. The existing "shop" may remain as an accessory use to an established primary residential use but shall not be used for commercial purposes unless subsequently legally permitted for such use. Parcels may not be created that result in a non-conforming use, such as an accessory structure on vacant property.

Washoe County Engineering and Capital Projects

2. The following conditions are requirements of the Engineering and Capital Projects, which shall be responsible for determining compliance with these conditions.

Contact: Wayne Handrock, 775.328.2315, whandrock@washoecounty.us

- a. Comply with the conditions of the Washoe County technical check for this map.
- b. Remove contours, structures, trees, poles and hydrants from the map.
- c. Add the FEMA floodplains to the map.
- d. Add the following note to the map: Any structures within a FEMA flood zone must comply with the Washoe County Development Code Article 416.
- e. All boundary corners must be set.
- f. Add a note to the map stating: No habitable structures shall be located on a fault that was active during the Holocene Epoch of geological time.
- g. Provide evidence of documented access to all parcels.
- h. Add a Security Interest Holder's Certificate to the map if applicable.
- i. Add the following note to the map; "All properties, regardless if they are located within or outside of a FEMA designated flood zone, may be subject to flooding. The property owner is required to maintain all drainage easements and natural drainages and not perform or allow unpermitted and unapproved modifications to the property that may have detrimental impacts to surrounding properties."

j. A financial assurance acceptable to the Engineering department in an amount sufficient to re-grade the site to a condition suitable for residential development shall be provided. In the event the applicant fails to comply with the conditions of approval or let the parcel map expire, said financial assurance shall be called by Washoe County to complete the required grading.

Washoe County Health District Environmental Health Services (EHS)

3. The following conditions are requirements of Environment Health Services, which shall be responsible for determining compliance with these conditions.

Contact: James English, 775.328.2610, jenglish@washoecounty.us

- a. Parcels 046-032-02 and 04 must locate their septic systems for EHS field verification to ensure that the systems are code compliant and that adequate space is available for a code compliant repair area, meeting all required setbacks. In all instances, the lot must allow sufficient space for two complete disposal systems, including all applicable and required setbacks. In the event that the septic is located off of the property, the system will need to be relocated to meet all setbacks prior to the signing of parcel map.
- b. EHS accepts third party locating with a receipt or uncovering of the tank and each end of the leach fields. EHS must be contacted to field inspect and verify the location.
- c. Newly proposed parcel boundary lines must be surveyed and staked in field at the time of field verification of the septic by EHS.
- d. After location and field verification of the septic locations, a plot must be provided to EHS showing the existing parcels, the verified septic and repair locations for each, and the proposed boundary lines. This will be entered into the property record as a verified septic location and must be completed prior to final approval of the parcel map.
- e. Washoe County Health District (WCHD) requires a test trench to be completed on each proposed parcel that does not currently have a septic system. If test trenches have been previously done, they will be accepted. Test trench reports must be provided prior to signing of parcel map. Test trench permit(s) require an application with WCHD prior to excavation and inspection.
- f. No known public water system is available to serve the new parcels. Applicant should consult with State of Nevada Division of Water Resources to ensure that all water rights issues associated with water provision for the new parcels are resolved.

Washoe County Planning and Building Division - Water Resources

4. The following conditions are requirements of the Water Resources Coordinator Manager, who shall be responsible for determining compliance with these conditions.

Contact: Vahid Behmaram, 775.954.4647, vbehmaram@washoecounty.us

- a. The subject parcel is not near any municipal, quasi-municipal or private water delivery infrastructure; therefore, resulting parcels will rely on Individual Domestic wells as their source of domestic water supply.
- b. Washoe County code requires that the applicant for a parcel map with parcels served by an individual domestic well, bring forth an approved and recorded "Affidavit of Relinquishment for Domestic Wells" by the Nevada State Engineer's office. The applicant shall complete the relinquishment process with the State Engineer's office and record the approved form with the County Recorder's office and submit a recorded copy to Washoe County as a pre-requisite to approval of their parcel map.

- c. The relinquishment form is available at the following site: http://water.nv.gov/forms/forms09/Relinquishment09.pdf
- d. Washoe County retains the authority to impose its own review and reject water rights which do not comply with Washoe County code and area plans. Therefore, a preview of water rights intended to support the project (prior to relinquishment process) will be helpful for both the applicant and Washoe County staff.
- e. The ground water rights subject to relinquishment MAY NOT be supplemental ground water which supplement primary surface water rights.
- f. The amount of water rights necessary is 2.00 acre-feet of ground water rights per newly created parcel. The original parcel is deemed exempt from the relinquishment process. In the way of an example, if one parcel is subdivided into a total of 4, there are 3 newly created parcels and one existing or remains thereof. This parcel map will create only 1 newly created parcel which will require the relinquishment of 2.00 acre-feet of ground water rights.
- g. The water rights must be in good standing with the State of Nevada, with current title. The water rights must be from the same hydrographic basin as the lands subject to the parcel map and comply with the appropriate area plan.

Truckee Meadows Fire Protection District (TMFPD)

- 5. The following conditions are requirements of the Truckee Meadows Fire Protection District, which shall be responsible for determining compliance with these conditions. Unless otherwise stated, these conditions shall be met prior to the issuance of any building or grading permit or on an ongoing basis (phased development) as determined by TMFPD.
 - Any future development of a single, multiple, or all parcels will be subject to currently adopted Fire and Wildland-Urban Interface Codes at the time of development on the specific parcel.
 - Contact Name Dale Way / Brittany Lemon, 775.326.6000, dway@tmfpd.us / blemon@tmfpd.us
 - a. The Truckee Meadows Fire Protection District (TMFPD) will require that this project meet the requirements of Washoe County Code 60 to include infrastructure, access, and water for fire suppression.

*** End of Conditions ***

Tentative Parcel Map Case Number WTPM21-0002 Page 5 of 5



WASHOE COUNTY

COMMUNITY SERVICES DEPARTMENT Engineering and Capital Projects

1001 EAST 9TH STREET RENO, NEVADA 89512 PHONE (775) 328-3600 FAX (775) 328.3699

INTEROFFICE MEMORANDUM

PARCEL MAP REVIEW

DATE: March 1, 2021

TO: Julee Olander, Planner - Department of Community Services

FROM: Wayne Handrock, PLS, Engineering and Capital Projects Division

SUBJECT: Parcel Map for: Boulder Creek Enterprises

Parcel Map Case No.: WTPM21-0002

APN: 046-032-02, 04 & 05 Review Date: March 1, 2021

The Engineering and Capital Projects Division has reviewed the subject parcel map and the following conditions must be successfully completed prior to final approval of this application by the Division.

- 1. Comply with the conditions of the Washoe County technical check for this map.
- 2. Remove contours, structures, trees, poles and hydrants from the map.
- 3. Add the FEMA floodplains to the map.
- 4. Add the following note to the map: Any structures within a FEMA flood zone must comply with the Washoe County Development Code Article 416.
- 5. All boundary corners must be set.
- 6. Add a note to the map stating: No habitable structures shall be located on a fault that was active during the Holocene Epoch of geological time.
- 7. Provide evidence of documented access to all parcels.
- 8. Add a Security Interest Holder's Certificate to the map if applicable.
- 9. Add the following note to the map; "All properties, regardless if they are located within or outside of a FEMA designated flood zone, may be subject to flooding. The property owner is required to maintain all drainage easements and natural drainages and not perform or allow unpermitted and unapproved modifications to the property that may have detrimental impacts to surrounding properties."









WASHOE COUNTY

COMMUNITY SERVICES INTEGRITY COMMUNICATION SERVICE

P.O. Box 11130 Reno, Nevada 89520-0027 Phone: (775) 328-3600 Fax: (775) 328-3699

February 18, 2021

TO: Julee Olander, Planner, CSD, Planning & Development Division

FROM: Vahid Behmaram, Water Management Planner Coordinator, CSD

SUBJECT: Tentative Parcel Map Case Number WTPM21-0002 (Boulder Creek)

Project description:

The applicant is proposing to approve a merger and re-subdivision of three parcels that are 2.48 acres, 5.29 acres, and 3.58 acres and create four parcels; two parcels will be 2.53 acres and the other two parcels will be 2.69 acres & 3.54 acres.

The property is located at 632 Old US Highway 395, Assessor's Parcel Numbers: 046-032-02, 046-032-04, & 046-032-05.

The Community Services Department (CSD) recommends approval of this project with the following Water Rights conditions:

- 1) The subject parcel is not near any municipal, quasi-municipal or private water delivery infrastructure; therefore, resulting parcels will rely on Individual Domestic wells as their source of domestic water supply.
- 2) Washoe County code requires that the applicant for a parcel map with parcels served by an individual domestic well, to bring forth an approved and recorded "<u>Affidavit of Relinquishment for Domestic Wells</u>" by the Nevada State Engineer's office. The applicant shall complete the relinquishment process with the State Engineer's office and record the approved form with the County Recorder's office and submit a recorded copy to Washoe County as a pre-requisite to approval of their parcel map.
- 3) The Relinquishment form is available at the following site: http://water.nv.gov/forms/forms09/Relinquishment09.pdf
- 4) Washoe County retains the authority to impose its own review and reject water rights which do not comply with Washoe County code and area plans. *Therefore, a preview of water rights intended to support the project (prior to relinquishment process) will be helpful for both the applicant and Washoe County staff.*
- 5) The ground water rights subject to relinquishment MAY NOT be supplemental ground water which supplement primary surface water rights.
- 6) The amount of water rights necessary is 2.00 acre-feet of ground water rights per newly created parcel. The original parcel is deemed exempt from the relinquishment process. In



WASHOE COUNTY

COMMUNITY SERVICES INTEGRITY COMMUNICATION SERVICE

P.O. Box 11130 Reno, Nevada 89520-0027 Phone: (775) 328-3600 Fax: (775) 328-3699

EXHIBIT B

the way of an example, if one parcel is subdivided into a total of 4, there are 3 newly created parcels and one existing or remains thereof. This parcel map will create only 1 newly created parcel which will require the relinquishment of 2.00 acre-feet of ground water rights.

7) The water rights must be in good standing with the State of Nevada, with current title. The water rights must be from the same hydrographic basin as the lands subject to the parcel map and comply with the appropriate area plan.



Julee Olander, Planner
Washoe County – Community Services Department
1001 E. Ninth St
Reno, NV 89512
775.328.3627

March 2, 2021

Re: WTPM21-0002 (Boulder Creek Enterprises Merger and Subdivision) – Conditions of Approval

<u>Truckee Meadows Fire Protection District (TMFPD)</u>

The following conditions are requirements of the Truckee Meadows Fire Protection District, which shall be responsible for determining compliance with these conditions. Unless otherwise stated, these conditions shall be met prior to the issuance of any building or grading permit or on an ongoing basis (phased development) as determined by TMFPD.

Any future development of a single, multiple, or all parcels will be subject to currently adopted Fire and Wildland-Urban Interface Codes at the time of development on the specific parcel.

Contact Name - Dale Way / Brittany Lemon, 775.326.6000, dway@tmfpd.us / blee@tmfpd.us / <

Fire Apparatus Access Roads

- 1. Fire apparatus access roads shall be in accordance with *International Fire Code* Appendix D and all other applicable requirements of the IFC. (IFC 503.1 / D101.1)
- 2. Approved fire apparatus access roads shall be required for every facility, building, or portion of a building hereafter constructed or moved into or within the jurisdiction. The fire apparatus access roads shall comply with the requirements of IFC Section 503 and Appendix D and shall extend to within 150 feet of all portions of the facility and all portions of the *exterior walls* of the first story of the building as measured by an *approved* route (as the hose lays around obstructions) around the exterior of the building or facility. (IFC 503.1.1)
- 3. Fire apparatus access roads shall have an all-weather surface and be capable of supporting the weight of Fire District apparatus (80,000 pounds). (IFC 503.2.3 / D102.1)
- 4. Fire apparatus access roads shall have a minimum width of 20 feet (with no parking), 26 feet (one side parking), and 32 feet (parking on both sides), exclusive of shoulders, and an unobstructed vertical clearance of not less than 13 feet 6 inches. (IFC 503.2.1 / D103.6.1 / D103.6.2)



- 5. Where a fire hydrant is located on a fire apparatus access road, the minimum road width shall be 26 feet (7925 mm), exclusive of shoulders (see Figure D103.1). (IFC D103.1)
- 6. Fire apparatus access roads less than the width required for parking on both sides shall be marked and/or signed in accordance with Section 503.3 and Appendix D103.6 to identify such roads or prohibit the obstruction thereof. The means by which fire lanes are designated shall be maintained in a clean and legible condition at all times and be replaced or repaired when necessary to provide adequate visibility. (IFC 503.3 / D103.6)
- 7. Fire apparatus access roads shall not exceed 10 percent in grade. Angles of approach and angles of departure must not exceed 6 percent for 25 feet before or after the grade change. (IFC D103.2 / 503.2.8)
- 8. Fire apparatus access roads shall have a minimum inside turning radius of 28 feet, and a minimum outside turning radius of 52 feet. (IFC D103.3)
- 9. Dead-end fire apparatus access roads in excess of 150 feet shall be provided with width and turnaround provisions inn accordance with Table D103.4. (IFC D103.4)
- 10. Gates across fire apparatus access roads shall comply with Appendix D103.5 and Sections 503.4 and 503.5.
- 11. Buildings four or more stories or 30 feet in height shall have at least two (2) means of fire apparatus access for each structure. (IFC D104.1)
- 12. Buildings exceeding 62,000 square feet in area shall have at least two (2) means of fire apparatus access for each structure. (IFC D104.2)
- 13. Where two (2) fire apparatus access roads are required, they shall be placed a distance apart equal to not less than one half the length of the maximum overall diagonal dimension of the lot or area to be served, measured in a straight line between accesses. (IFC D104.3)
- 14. Where the vertical distance between the grade plane and the highest roof surface exceeds 30 feet *approved* <u>aerial</u> fire apparatus access roads shall be provided. (IFC D105.1)
- 15. When aerial fire apparatus access roads are required, aerial fire apparatus access roads shall have a minimum unobstructed width of 26 feet, exclusive of shoulders, in the immediate vicinity of the building or portion thereof. (IFC D105.2)
- 16. When aerial fire apparatus access roads are required, one or more of the required access routes meeting this condition shall be located not less than 15 feet and not greater than 30 feet from the building, and shall be positioned parallel to one entire side of the building. The side of the building on which the aerial fire apparatus access road is positioned shall be approved by the *fire code official*. (IFC D105.3)
- 17. When aerial fire apparatus access roads are required, overhead utility and power lines shall not be located over the aerial fire apparatus access road or between the aerial fire apparatus road and the building. Other obstructions shall be permitted to be placed with the approval of the *fire code official*. (IFC D105.4)



Fire Protection Water Supplies

- 1. An approved water supply capable of supplying the required fire flow for fire protection shall be provided to premises on which facilities, buildings or portions of buildings are hereafter constructed or moved into or within the jurisdiction. (IFC 507.1)
- 2. The number of fire hydrants available to a building shall be not less than the minimum specified in Table C102.1. (IFC C102.1)
- 3. Fire hydrant systems shall comply with Washoe County Standard Detail W-23 and IFC Sections 507.5.1 through 507.5.6. (IFC 507.5 / Washoe County Code)
- 4. Fire hydrants must be spaced at a maximum separation of 500 feet along the required apparatus access lane in residential areas and 1,000 feet where not required for structures to provide for transportation hazards. Hydrant spacing may be increased by 125 feet if all structures within the development are provided with fire sprinkler protection. There is no allowable increase for hydrants installed for transportation hazards. (IFC Table C102.1)
- 5. In developments with R-3 occupancies, where a portion of the facility or building hereafter constructed or moved into or within the jurisdiction is more than 600 feet (122 m) from a hydrant on a fire apparatus access road, as measured by an approved route around the exterior of the facility or building, on-site fire hydrants and mains shall be provided where required by the fire code official. (IFC 507.5.1)
- 6. Unobstructed access to fire hydrants shall be maintained at all times. The fire department shall not be deterred or hindered from gaining immediate access to fire protection equipment or fire hydrants. (IFC 507.5.4)
- 7. A 3-foot minimum clear space shall be maintained around the circumference of fire hydrants, as measured from the furthest edge of a fire hydrant in any direction. (IFC 507.5.5)
- 8. Fire hydrants shall not be located within six feet of a driveway, power pole, or light standard. (IFC 507.5.6)
- 9. Fire hydrants shall be located adjacent to apparatus access lanes and a minimum of four feet and a maximum of seven feet from back of curb. Provide a detail on the plans. (IFC 507.5.6)
- 10. Fire hydrants shall have a concrete pad around the base in accordance with Washoe County Standard Detail W-23.





International Wildland-Urban Interface Code

- 1. All parcels located in other than a Low Hazard WUI Rating shall comply with all provisions of the IWUI as adopted and amended by TMFPD and Washoe County Building.
- 2. The IWUI Fire Hazard designation for your project is available on the provided Washoe Regional Mapping System link. (https://gis.washoecounty.us/wrms/firehazard). After you have found your property using the address search feature, the color of the background area will indicate your wildland fire risk.
- When you have determined your Fire Risk Rating use the link provided, to determine the IWUIC construction and defensible space requirements.
 (https://www.washoecounty.us/building/Files/Files/2012%20WUI%20CODE%20GUIDE rev%2 011-25-13.pdf).





February 24, 2021

Washoe County Community Services Planning and Development Division PO Box 11130 Reno, NV 89520-0027

RE: Boulder Creek Parcel Map; 046-032-02, 4, 5 Tentative Parcel Map; WTPM21-0002

Dear Washoe County Staff:

The following conditions are requirements of the Washoe County Health District, Environmental Health Division (EHS), which shall be responsible for determining compliance with these conditions.

- a) Parcels 046-032-02 and 04 must locate their septic systems for EHS field verification to ensure that the systems are code compliant and that adequate space is available for a code compliant repair area, meeting all required setbacks. In all instances, the lot must allow sufficient space for two complete disposal systems, including all applicable and required setbacks. In the event that the septic is located off of the property, the system will need to be relocated to meet all setbacks prior to the signing of parcel map.
 - a. EHS accepts third party locating with a receipt or uncovering of the tank and each end of the leach fields. EHS must be contacted to field inspect and verify the location.
 - b. Newly proposed parcel boundary lines must be surveyed and staked in field at the time of field verification of the septic by EHS.
- b) After location and field verification of the septic locations, a plot must be provided to EHS showing the existing parcels, the verified septic and repair locations for each, and the proposed boundary lines. This will be entered into the property record as a verified septic location and must be completed prior to final approval of the BLA.
- c) Washoe County Health District (WCHD) requires a test trench to be completed on each proposed parcel that does not currently have a septic system. If test trenches have been previously done, they will be accepted. Test trench reports must be provided prior to signing of parcel map. Test trench permit(s) require an application with WCHD prior to excavation and inspection.
- d) No known public water system is available to serve the new parcels. Applicant should consult with State of Nevada Division of Water Resources to ensure that all water rights issues associated with water provision for the new parcels are resolved.



02/24/2021

Boulder Creek Parcel map; 046-032-02 Tentative Parcel Map; WTPM21-0002

Page 2

If you have any questions or would like clarification regarding the foregoing, please contact David Kelly regarding all EHS comments.

Sincerely,

David Kelly

EHS Supervisor

Environmental Health Services

Washoe County Health District

From: Rosa, Genine
To: Olander, Julee

Subject: Tentative Parcel Map Case Number WTPM21-0002 (Boulder Creek)

Date: Monday, February 22, 2021 11:08:25 AM

No Comments

Genine

Environmental Engineer II O: (775) 784-7204 | C: (775) 420-9185

*My schedule is 4 x 10's M-Th 7-5:30 off on Fridays.



From: Rosa, Genine

Sent: Monday, February 22, 2021 11:07 AM **To:** Olander, Julee < JOlander@washoecounty.us>

Subject: Special Use Permit Case Number WSUP21-0004 (Cooper Grading)

If disturbance will be greater than 1 acre then a Dust Control Permit will be required prior to breaking ground, failure to do so may result in enforcement action resulting in a Notice of Violation with associated fines.

For Dust Control Permit questions call AQMD at 775-784-7200 or visit <u>www.OurCleanAir.com</u>.

Genine Rosa

Environmental Engineer II | Air Quality Management Division | Washoe County Health District grosa@washoecounty.us | O: (775) 784-7204 | C: (775) 420-9185 | 1001 E. Ninth St., Bldg. B, Reno, NV 89512

www.OurCleanAir.com



^{*}My schedule is $4 \times 10'$ s M-Th 7-5:30 off on Fridays.

From: Gil, Donald

To: Olander, Julee

Subject: FW: February Agency Review Memo I

Date: Friday, February 19, 2021 3:28:44 PM

Attachments: February Agency Review Memo I.pdf

image001.png

Importance: High

Julee,

The Washoe County Sheriff's Office Patrol Division has no issues or concerns with Item #4.

Thank you,

Don

Don Gil

Captain – Patrol Division

911 Parr Blvd. Reno, NV 89512

Desk: 775-328-3354

Email: dgil@washoecounty.us Web: www.WashoeSheriff.com

From: Fagan, Donna < DFagan@washoecounty.us>

Sent: Tuesday, February 16, 2021 3:10 PM **To:** Gil, Donald <DGil@washoecounty.us> **Subject:** February Agency Review Memo I

Captain Gil,

Please find the attached Agency Review Memo with cases received this month by CSD, Planning and Building.

You've been asked to review items #1 and #4. Click on the highlighted item descriptions for a link to the application.

Please send any questions, comments or conditions to the planner for that item.

Thank you, Donna

Donna Fagan

Planning and Building Division | Community Services Department

dfagan@washoecounty.us | Office: 775.328.3616



1001 E. 9th Street, Reno, NV 89521 Email: planning@washoecounty.us From: Program, EMS
To: Olander, Julee

Subject: FW: February Agency Review Memo I

Date: Wednesday, February 17, 2021 4:15:50 PM

Attachments: February Agency Review Memo I.pdf

image001.png

My apologies, regarding the Special Use Permit Tentative Parcel Map Case Number WTPM21-0002 (Boulder Creek).

Julie D Hunter, M.S.

EMS Coordinator | Division of Epidemiology and Public Health Preparedness | Washoe County Health District idhunter@washoecounty.us | (775) 326-6043 | 1001 E. Ninth St., Reno, NV 89512



Please take our customer satisfaction survey (English version or Spanish version)

From: Program, EMS <EMSProgram@washoecounty.us>

Sent: Wednesday, February 17, 2021 4:04 PM **To:** Olander, Julee < JOlander@washoecounty.us> **Subject:** FW: February Agency Review Memo I

Good afternoon Julee,

The EMS Program does not currently have any comments regarding Special Use Permit Case Number WSUP21-0004 (Copper Grading) included in February Agency Review Memo I. Please let me know if you have any questions.

Thank you, Julie

Julie D Hunter, M.S.

EMS Coordinator | Division of Epidemiology and Public Health Preparedness | Washoe County Health District idhunter@washoecounty.us | (775) 326-6043 | 1001 E. Ninth St., Reno, NV 89512



Please take our customer satisfaction survey (English version or Spanish version)

From: Fagan, Donna < DFagan@washoecounty.us>

Sent: Tuesday, February 16, 2021 3:13 PM

To: Rosa, Genine <<u>Grosa@washoecounty.us</u>>; Restori, Joshua <<u>JRestori@washoecounty.us</u>>; English, James <<u>JEnglish@washoecounty.us</u>>; Rubio, Wesley S <<u>WRubio@washoecounty.us</u>>; Kelly,

David A < DAKelly@washoecounty.us >; Program, EMS < EMSProgram@washoecounty.us >

Cc: EHS Plan Review < <u>EHSPlanReview@washoecounty.us</u>>

Subject: February Agency Review Memo I

Gina/Josh, Jim/Wes/David, and EMS,

Please find the attached Agency Review Memo with cases received this month by CSD, Planning and Building.

You've each been asked to review the items as indicated below. Click on the highlighted item descriptions for a link to the application.

Gina/Josh: Items 2 and 4

Jim/Wes/David: Items 1, 2, and 4

EMS: Items 1 and 4

Please send any questions, comments or conditions to the planner for that item.

Thank you, Donna



Donna Fagan

Planning and Building Division | Community Services Department

dfagan@washoecounty.us | Office: 775.328.3616

1001 E. 9th Street, Reno, NV 89521 Email: <u>planning@washoecounty.us</u>



Washoe-Storey Conservation District

Bret Tyler Chairmen Jim Shaffer Treasurer Cathy Canfield Storey app Jean Herman Washoe app

1365 Corpotate Blvd. RenoNV 89502 775 857-8500 ext. 131 nevadaconservation.com

February 24, 2021

Washoe County Community Services Department

C/O Julee Olander, Planner

1001 E Ninth Street, Bldg. A

Reno, NV 89512

R: WTPM21-0002 Boulder Creek

Dear Julee,

In reviewing the merger and resub- division of three parcels, the Conservation District has no comments.

Thank you for providing us the opportunity to review the project that may have impacts on our natural resources.

Sincerely,

Shaffer-Tyler

Washoe County Development Application

Your entire application is a public record. If you have a concern about releasing personal information, please contact Planning and Building staff at 775.328.6100.

Project Information S		staff Assigned Case No.:	
Project Name: Boulder Cre	ek Enterprises	Merger and Re-Subdivisi	on, Parcel Map
Project A Merger and F Description:	Re-Parcel of Was	hoe County APN's 046-032	2-02, 04 & 05
Project Address: 3230 Ophir Hill R	d. Washoe County NV 897	704	
Project Area (acres or square fe			
Project Location (with point of re		streets AND area locator):	
Old US Highway 395, App	orox. 3700 feet so	outh of Bowers Mansion Rd	, Washoe Valley
Assessor's Parcel No.(s):	Parcel Acreage:	Assessor's Parcel No.(s):	Parcel Acreage:
046-032-02	2.48 Acres	046-032-05	3.58Acres
046-032-04	5.29 Acres		
Indicate any previous Washo	e County approval	s associated with this applicat	ion:
Case No.(s).			
Applicant Inf	ormation (attach	additional sheets if necess	ary)
Property Owner:		Professional Consultant:	
Name: Linda Burdick of Burdick Excavating	& Boulder Creek Enterprises	Name: John Gomez (Lumos & Asso	ciates)
Address: P.O. Box 22330		Address: 9222 Prototype Dr.	
Carson City, NV	Zip: 89721	Reno, NV	Zip: 89521
Phone: 775-297-4566	Fax:	Phone: 775-827-6111	Fax:
Email: jgomez@lumosinc.com		Email: gomez@Lumosinc.com	
Cell: 530-362-1095	Other:	Cell: 775-232-4837 Other:	
Contact Person: Linda Burdick		Contact Person: John Gomez	
Applicant/Developer:		Other Persons to be Contact	ed:
Name: John Gomez (Lumos & Assoc	ciates)	Name:	
Address: 9222 Prototype Dr.		Address:	
Reno, NV	Zip: 89521		Zip:
Phone: 775-827-6111	Fax:	Phone:	Fax:
Email: jgomez@Lumosinc.com		Email:	:
Cell: 775-232-4837	Other:	Cell:	Other:
Contact Person: John Gomez		Contact Person:	COMMAND
44.500	For Office	Use Only	na nya minina nya mana mana ka kasalahua kaka ka ka ka ka mana mana mana ka ka ka ka ka mana ka ka ka ka mana
Date Received:	Initial:	Planning Area:	
County Commission District:		Master Plan Designation(s):	
CAB(s):		Regulatory Zoning(s):	

Tentative Parcel Map Application Supplemental Information

(All required information may be separately attached)

 What is the location (address or distance and direction from nearest i 	intersection)?
--	----------------

3230 Ophir Hill Rd. off of Old US Highway 395, Approx. 3700 feet south of Bowers Mansion Rd, Washoe Valley

a. Please list the following:

APN of Parcel	Land Use Designation	Existing Acres
046-032-02	Rural Use with Common Area (Formerly aggregates & Quarries) HDR	5.29 acres
046-032-04	Rural Use with Common Area (Formerly aggregates & Quarries) HDR	2.48 Acres
046-032-05	Rural Use with Common Area (Formerly aggregates & Quarries)	3.58 Acres

2. Please describe the existing conditions, structures, and uses located at the site:

There are 3 Permanent structures on the site. Current use is for material processing and storage

3. What are the proposed lot standards?

	Parcel 1	Parcel 2	Parcel 3	Parcel 4
Proposed Minimum Lot Area	2.53 Ac	2.53Ac.	2.69 Ac.	3.54 Ac.
Proposed Minimum Lot Width	150	150	150	150

4. For parcel with split zoning what is the acreage/square footage of each zoning in the new parcels?

N/A	Parcel 1	Parcel 2	Parcel 3	Parcel 4
Proposed Zoning Area				
Proposed Zoning Area				

5. Was the parcel or lot that is proposed for division created (recorded) within the last 5 years? (If yes, public review of the parcel map will be required. See Planning and Building staff for additional materials that are required to be submitted.)

☐ Yes ☐ N	0

6. Utilities:

a. Sewer Service	N/A (private septic systems)
b. Electrical Service/Generator	NV Energy
c. Water Service	N/A (Private Wells)

- 7. Please describe the source of the water facilities necessary to serve the proposed tentative parcel map:
 - a. Water System Type:

Individual wells		
□ Private water	Provider:	
☐ Public water	Provider:	

	b.	Available: N/A								
		☐ Now	☐ 1-3 years	☐ 3-5 years	☐ 5+ years					
	c.	Washoe County Capital Improvements Program project?								
		☐ Yes		■ No						
8.										
	a.	Sewage System Type:								
		Individual sep								
		☐ Public system	Provider:							
	b.	Available: N/A								
		☐ Now	☐ 1-3 years	☐ 3-5 years	☐ 5+ years					
	C.	Washoe County Capital Improvements Program project?								
		☐ Yes		■ No						
	req	uired: Permit #	TBD quantity of water	er rights you have availa acre-feet per year	2.0					
	-	Certificate #	TBD	acre-feet per year	2.0					
	C.	Surface Claim #	TBD	acre-feet per year	2.0					
	d.	Other, #	TBD	acre-feet per year	2.0					
	a.	Title of those rights (as filed with the State Engineer in the Division of Water Resources of the Department of Conservation and Natural Resources):								
	N.	/A								
10.	des	scribe the impact the	ntain wetlands? (If yes, proposal will have on th J.S. Army Corps of Engine	please attach a prelimin e wetlands. Impacts to th eers.)	ary delineation map and e wetlands may require a					
		Yes 🗹 No	If yes, include a separa	ate set of attachments and	maps.					
11.	yes	s, and this is the seco	slopes or hillsides in exc and parcel map dividing the pment Code will apply.)	eess of 15 percent and/or his property, Article 424, H	significant ridgelines? (If illside Development of the					
		Yes 🖸 No	If yes, include a separa	ate set of attachments and	maps.					

12.	subj Hyd	ect to a	valar Resou	nches, rce as	eologic hazards such as active faults; hillside or mountainous areas; is it landslides, or flash floods; is it near a water body, stream, Significant defined in Article 418, or riparian area such as the Truckee River, and/or an arge
		Yes		No	If yes, include a separate set of attachments and maps.
13.	Cou		lopm		I map involve common open space as defined in Article 408 of the Washoe de? (If so, please identify all proposed non-residential uses and all the open
		Yes	Ø	No	If yes, include a separate set of attachments and maps.
14.					osed, will the community be gated? If so, is a public trail system easement division?
	No				
15.					policies of the adopted area plan in which the project is located that require policies and how does the project comply.
		Yes	Ø	No	If yes, include a separate set of attachments and maps.
16.					area plan modifiers in the Development Code in which the project is located If so, which modifiers and how does the project comply?
	No				
17.					rticle 418, Significant Hydrologic Resources? If yes, please address Special ithin Section 110.418.30 in a separate attachment.
		Yes		No	If yes, include a separate set of attachments and maps.
					Grading
(1) bui imp cub yar per pro roa dra	Distuiding orteo pic ya dis to mane interest of the contract o	Irbed and Is and I and parts of each	rea e ands lacec earth avate	xceedi caping I as fil to be i ed, wh structu	ng additional questions if the project anticipates grading that involves: ng twenty-five thousand (25,000) square feet not covered by streets, i; (2) More than one thousand (1,000) cubic yards of earth to be I in a special flood hazard area; (3) More than five thousand (5,000) imported and placed as fill; (4) More than one thousand (1,000) cubic ether or not the earth will be exported from the property; or (5) If a re will be established over four and one-half (4.5) feet high. If your above criteria, you shall either provide a preliminary grading and
18.	wing a spe	design s and no ecial use	plai ot dis	n for r closed nit for	review OR if these criteria are exceeded with the final construction at the Tentative Parcel Map Application, you shall be required to apply grading and you will be delayed up to three months, if approved. material are you proposing to excavate on site?

	anticipated, where will the material be sent? If the disposal site is within unincorporated Washoo County, what measures will be taken for erosion control and revegetation at the site? If none, how are you balancing the work on-site?
	N/A There is no proposed grading at this time
	Can the disturbed area be seen from off-site? If yes, from which directions, and which properties o roadways? What measures will be taken to mitigate their impacts?
	N/A There is no proposed grading at this time
	What is the slope (Horizontal/Vertical) of the cut and fill areas proposed to be? What methods will be used to prevent erosion until the revegetation is established?
	N/A There is no proposed grading at this time
	Are you planning any berms and, if so, how tall is the berm at its highest? How will it be stabilized and/or revegetated?
	N/A There is no proposed grading at this time
١	Are retaining walls going to be required? If so, how high will the walls be, will there be multiple walls with intervening terracing, and what is the wall construction (i.e. rockery, concrete, timber, manufactured block)? How will the visual impacts be mitigated?
	N/A There is no proposed grading at this time
	Will the grading proposed require removal of any trees? If so, what species, how many, and of what size?
	N/A There is no proposed grading at this time
	What type of revegetation seed mix are you planning to use and how many pounds per acre do you intend to broadcast? Will you use mulch and, if so, what type?

N/A	
Have you reviewed you incorporated the	d the revegetation plan with the Washoe Storey Conservation District? If yes, have been been been been been been been be
N/A	
_	
Surveyor:	
Surveyor: Name	John A. Gomez
	John A. Gomez 9222 Prototype Dr. Reno, NV 89521
Name	
Name Address	9222 Prototype Dr. Reno, NV 89521
Name Address Phone	9222 Prototype Dr. Reno, NV 89521 775-827-6111
Name Address Phone Cell	9222 Prototype Dr. Reno, NV 89521 775-827-6111 775-232-4837

OWNER'S CERTIFICATE

THIS IS TO CERTIFY THAT THE UNDERSIGNED, LINDA BURDICK, PRESIDENT OF BOULDER CREEK ENTERPRISES, A NEVADA CORPORATION & BURDICK EXCAVATING COMPANY INC. A CALIFORNIA CORPORATION IS THE OWNER OF THE TRACTS OF LAND REPRESENTED ON THIS PLAT AND HAS CONSENTED TO THE PREPARATION AND RECORDATION OF THIS PLAT AND THAT THE SAME IS EXECUTED IN COMPLIANCE WITH AND SUBJECT TO THE PROVISIONS OF N.R.S. CHAPTER 278, AND THAT THE EASEMENTS AS SHOWN FOR ACCESS, AND PUBLIC UTILITIES ARE HEREBY GRANTED.

DAVIS CREEK REGIONAL PARK

DATE LINDA BURDICK TITLE:

THIS INSTRUMENT WAS ACKNOWLEDGED BEFORE ME ON **S**:S: STATE OF

BY
BOULDER CREEK ENTERPRISES & BURDICK EXCAVATING COMPANY INC.,
PERSONALLY APPEARED BEFORE ME, A NOTARY PUBLIC, WHO ACKNOWLEDGED
THAT THEY EXECUTED THE ABOVE INSTRUMENT.

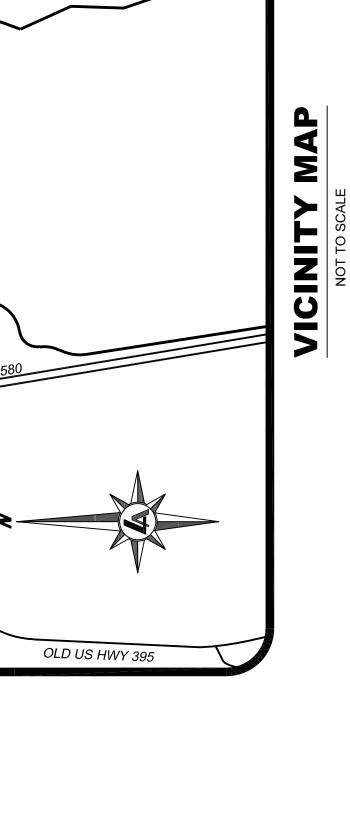
SITE

NOTARY PUBLIC (MY COMMISSION EXPIRES

TITLE COMPANY CERTIFICATE

THE UNDERSIGNED HEREBY CERTIFIES THAT THIS PLAT HAS BEEN EXAMINED AND THAT LINDA BURDICK, OWNER OF RECORD AN INTEREST IN THE LAND DELINEATED HEREON AND THAT THEY ARE THE ONLY OWNER OF THE RECORD OF SAID LAND; THAT NO ONE HOLDS OF RECORD A SECURITY INTEREST IN THE LANDS EXCEPT AS SHOWN BELOW; THAT THERE ARE NO LIENS OF RECORD AGAINST THE LAND DELINEATED HEREON, OR ANY PART THEREOF FOR DELINQUENT STATE, COUNTY, MUNICIPAL, FEDERAL, OR LOCAL TAXES OR ASSESSMENTS COLLECTED AS TAXES OR SPECIAL ASSESSMENTS, AND THAT A GUARANTEE DATED,

20__, FOR THE BENEFIT FOR WASHOE COUNTY, STATE OF NEVADA, HAS BEEN ISSUED WITH REGARD TO ALL OF THE ABOVE. WESTERN TITLE COMPANY



SURVEYOR'S CERTIFICATE

I, JOHN A. GOMEZ, A PROFESSIONAL LAND SURVEYOR LICENSED IN THE STATE OF NEVADA, LUMOS AND ASSOCIATES, INC., CERTIFY THAT:

1) THIS PLAT REPRESENTS THE RESULTS OF A SURVEY CONDUCTED UNDER MY DIRECT SUPERVISION AT THE INSTANCE OF LINDA BURDICK.

AND THE SURVEY

3) THIS PLAT COMPLIES WITH THE APPLICABLE STATE STATUTES AND ANY LOCAL ORDINANCES IN EFFECT ON THE DATE THAT THE GOVERNING BODY GAVE ITS FINAL APPROVAL. 2) THE LANDS SURVEYED LIE WITHIN THE SE 1/4 OF SECTION 34 AND , T.17 N., R.19 E., M.D.M., WAS COMPLETED ON JANUARY 22, 2021.

4) THE MONUMENTS DEPICTED ON THE PLAT ARE OF THE CHARTER SHOWN, OCCUPY THE POSITIONS INDICATED AND ARE OF SUFFICIENT NUMBER AND DURABILITY.

No. 20123 JOHN A. GOMEZ, P.L.S NEVADA CERTIFICATE

UTILITY COMPANY'S CERTIFICATE

THE UTILITY EASEMENTS SHOWN ON THIS PLAT HAVE BEEN CHECKED, ACCEPTED AND APPROVED BY THE UNDERSIGNED CABLE TV, PUBLIC UTILITY COMPANIES, AND TRUCKEE MEADOWS WATER AUTHORITY.

NV ENERGY BY: TITLE:

DATE

DATE NEVADA BELL d/b/a AT&T NEVADA BY: CLIFF COOPER TITLE: MGR-OSP PLANNING AND ENGINEERING DESIGN CHARTER COMMUNICATIONS BY: ANTHONY LEFANTO TITLE:

WASHOE COUNTY COMMUNITY SERVICES DEPARTMENT BY: TIMOTHY SIMPSON, P.E. TITLE:

CERTIFICATE

THIS FINAL MAP IS APPROVED AND ACCEPTED THIS DAY OF , 2021, BY THE DIRECTOR OF PLANNING AND DEVELOPMENT OF WASHOE COUNTY, NEVADA IN ACCORDANCE NEVADA REVISED STATUTES 278.471 THROUGH 278.4725

THE FINAL PARCEL MAP CASE NO. MEETS ALL APPLICABLE STATUTES, ORDINANCES AND CODE PROVISIONS; IS IN SUBSTANTIAL CONFORMANCE WITH THE PRELIMINARY TENTATIVE MAP AND ITS CONDITIONS, WHICH ARE INCORPORATED HEREIN BY THIS REFERENCE, AND THOSE CONDITIONS HAVE BEEN SATISFIED FOR RECORDATION OF THIS MAP.

DIRECTOR OF PLANNING AND DEVELOPMENT

TAX CERTIFICATE

WASHOE COUNTY TREASURER

046-032-02, 046-032-04 & 046-032-05

A.P.N.

ITS CERTIFICATE

THE PROJECT/DEVELOPMENT DEPICTED ON THIS MAP IS IN CONFORMANCE WITH THE PROVISIONS OF ARTICLE 422 OF WASHOE COUNTY CHAPTER 110 DEVELOPMENT CODE.

DATE

WASHOE COUNTY COMMUNITY SERVICES DEPARTMENT

WATER AND SEWER RESOURCE REQUIREMEN

MOJRA HAUENSTEIN DIRECTOR OF PLANNING AND DEVELOPMENT DIVISION

DEPUTY TREASURER NAME:

RECORDS FILE FOR RECORD AT THE REQUEST OF LUMOS & ASSOCIATES, INC. MINUTES PAST O'CLOCK ...M., OFFICIAL OF WASHOE COUNTY, NEVADA. DAY OF KALIE M. WORK COUNTY RECORDER ON THIS 2021, AT FEE:

SITUATE WITHIN A PORTION OF THE SE 1/4 OF SECTION 34 SECTION 34 TOWNSHIP 18 NORTH, RANGE 20 EAST, M.D.M.

A MERGER & RESUBDIVISION OF PARCELS DESCRIBED IN DEED DOCUMENTS NO. 3017446 & 1989246

BOULDER CREEK ENTERPRISES

TENTATIVE PARCEL MAP

Drawn By: JAG Sheet: 1 of 2 Job No.: 9103.001 Drawing No.: 9103000SURVEY

9222 PROTOTYPE DRIVE RENO, NEVADA 89521 TEL (775) 827-6111

LUMOSINC.COM

THE UNDERSIGNED HEREBY CERTIFIES THAT ALL PROPERTY TAXES ON THE LAND SHOWN HEREON FOR THE FISCAL YEAR HAVE BEEN PAID AND THAT THE FULL AMOUNT OF ANY DEFERRED PROPERTY TAXES FOR THE CONVERSION OF THE PROPERTY FROM AGRICULTURAL USE HAS BEEN PAID PURSUANT TO N.R.S. 361A.265.

DATE:

FILED No.

THIS MAP IS APPROVED BY THE WASHOE COUNTY DISTRICT BOARD OF HEALTH. THIS APPROVAL CONCERNS SEWAGE DISPOSAL, WATER POLLUTION, WATER QUALITY, AND WATER SUPPLY FACILITIES. THIS MAP HAS BEEN FOUND TO MEET ALL APPLICABLE REQUIREMENTS AND PROVISIONS OF THE ENVIRONMENTAL HEALTH SERVICES DIVISION OF THE WASHOE COUNTY PUBLIC HEALTH DISTRICT.

FOR THE DISTRICT BOARD OF HEALTH

DISTRICT BOARD OF HEALTH CERTIFICATE

